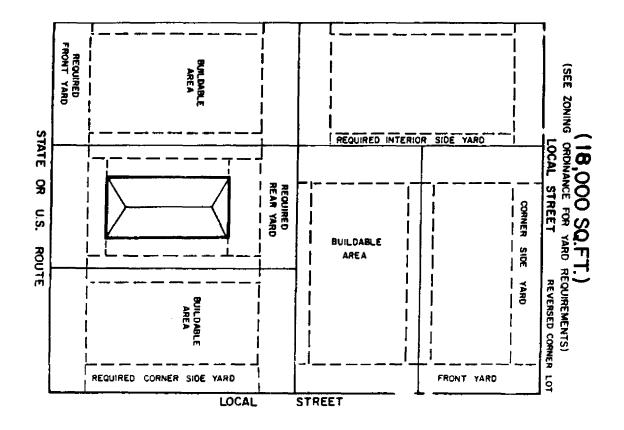
#### **APPENDIX: ILLUSTRATIONS AND DIAGRAMS**

#### Section

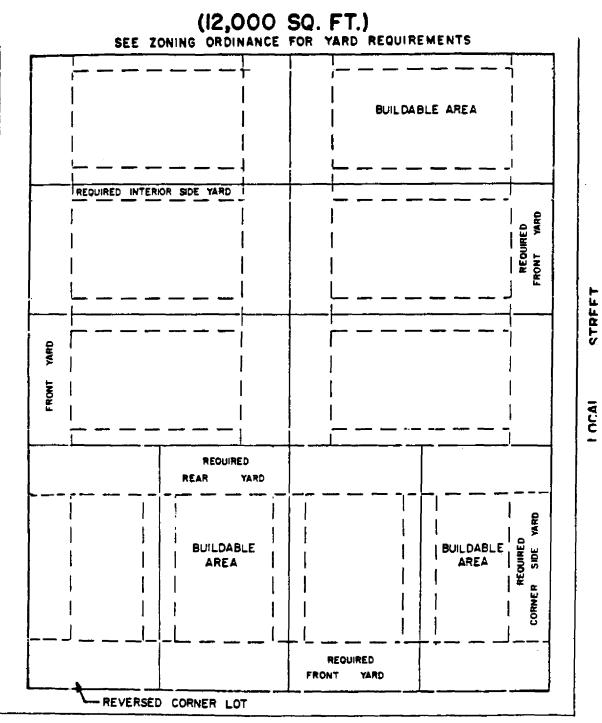
- 1. Corner and reverse corner side yards R-1 One-Family Residence District
- 2. Corner and reverse corner side yards R-2 One-Family Residence District
- 3. Corner and reverse corner side yards R-3 One-Family Residence District
- 4. Good vision clearance
- 5. Example of residential lot types
- 6. Corner lot diagram
- 7. Lot types
- 8. Lot width and lot depth explained
- 9. Zoning district map

#### §1. CORNER AND REVERSE CORNER SIDE YARDS - R-1 ONE-FAMILY RESIDENCE DISTRICT.



(Ord. 77-08, passed 6-28-77)

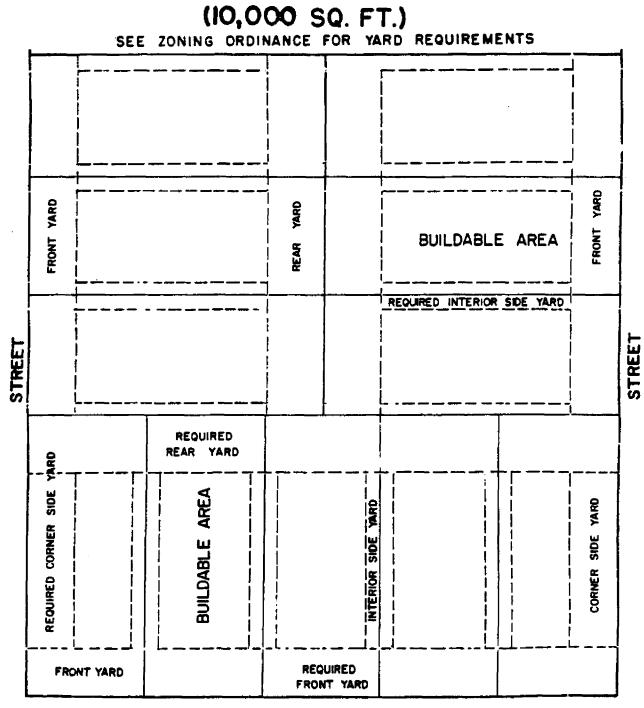
# §2. CORNER AND REVERSE CORNER SIDE YARDS - R-2 ONE-FAMILY RESIDENCE DISTRICT.



STATE OR U.S. ROUTE

(Ord. 77-08, passed 6-28-77)

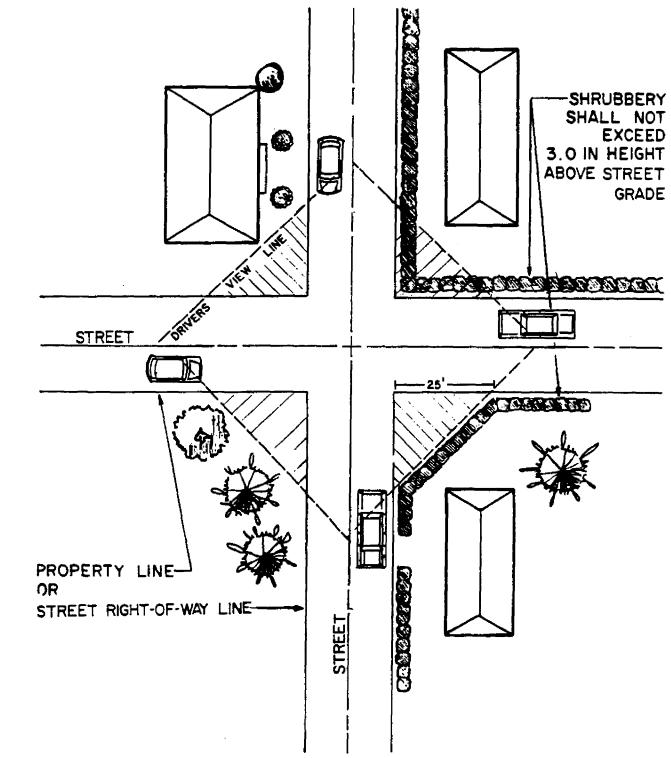
#### §3. CORNER AND REVERSE CORNER SIDE YARDS - R-3 ONE-FAMILY RESIDENCE DISTRICT.



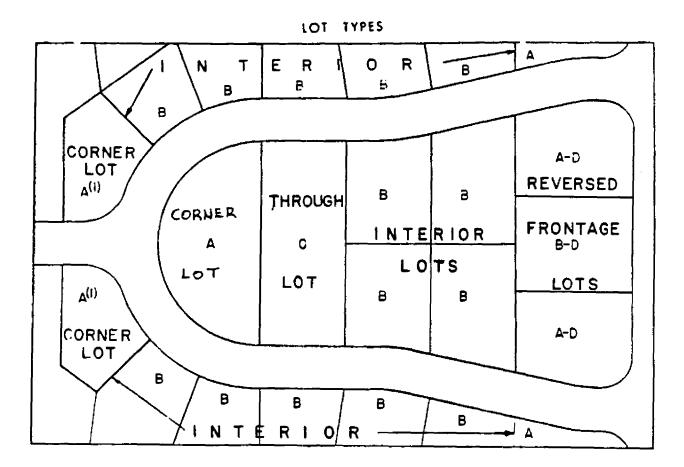


(Ord. 77-08, passed 6-28-77)

### § 4. GOOD VISION CLEARANCE.



(Ord. 77-08, passed 6-28-77)



#### § 5. EXAMPLE OF RESIDENTIAL LOT TYPES.

#### LOT TYPES

Corner Lot: A lot situated at the junction of and abutting on two (2) or more intersecting streets; or a lot at the point of deflection in alignment of a single street; the interior angle of which is one hundred and thirty (130) degrees or less. See lots marked A (1) in lot types diagram.

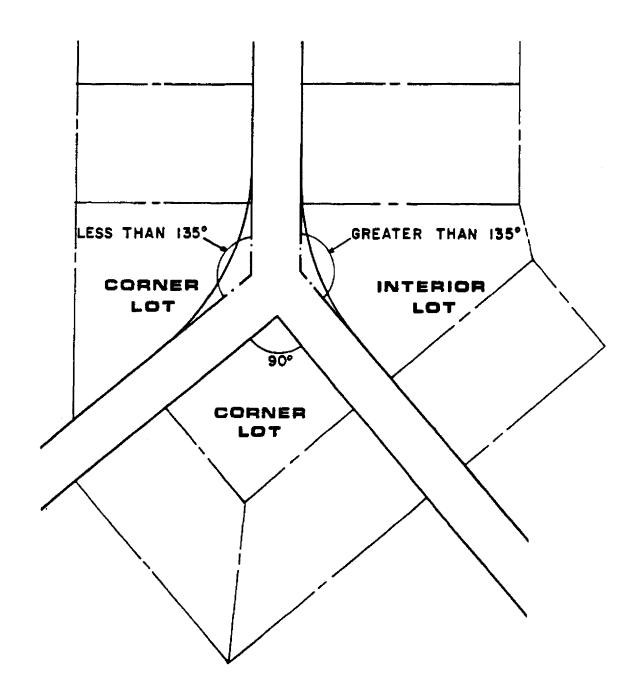
Interior Lot: A lot other than a corner lot with only one (1) frontage on a street other than an alley. See lots marked B in lot types diagram.

Through Lot: A lot having frontage on two (2) parallel or approximately parallel streets and which is not a corner lot. On a through lot both street lines shall be deemed front lot lines. See lot marked C in lot types diagram.

Reverse Corner Lot: A corner lot, the rear of which abuts upon the side of another lot, whether across an alley or not.

(Ord. 77-08, passed 6-28-77)

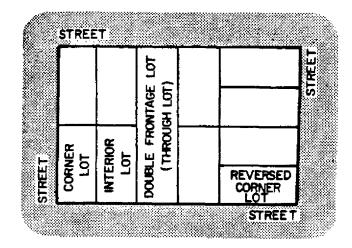
#### § 6. CORNER LOT DIAGRAM.

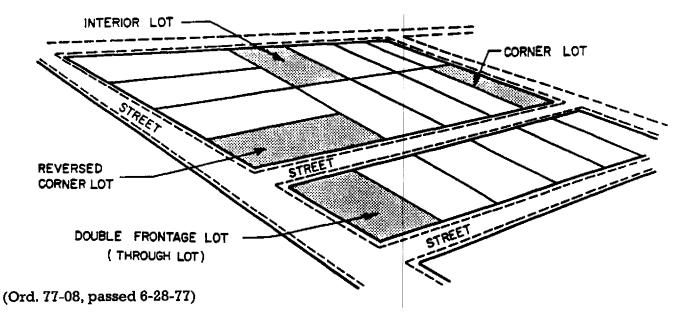


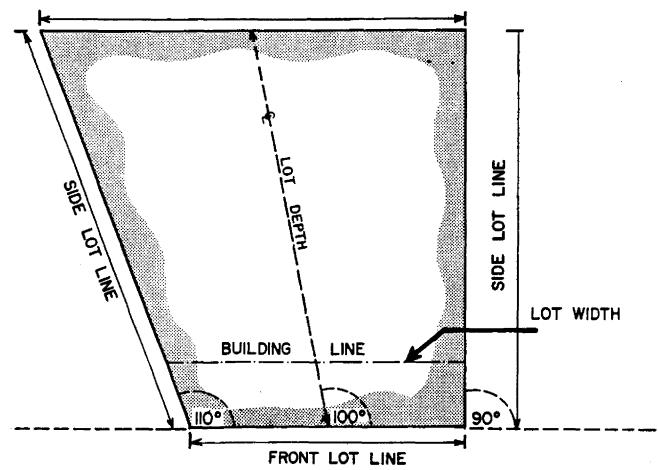
(Ord. 77-08, passed 6-28-77)

# EXAMPLE OF RESIDENTIAL LOT TYPES

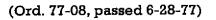
SEE ZONING ORDIANCE FOR YARD REQUIREMENTS





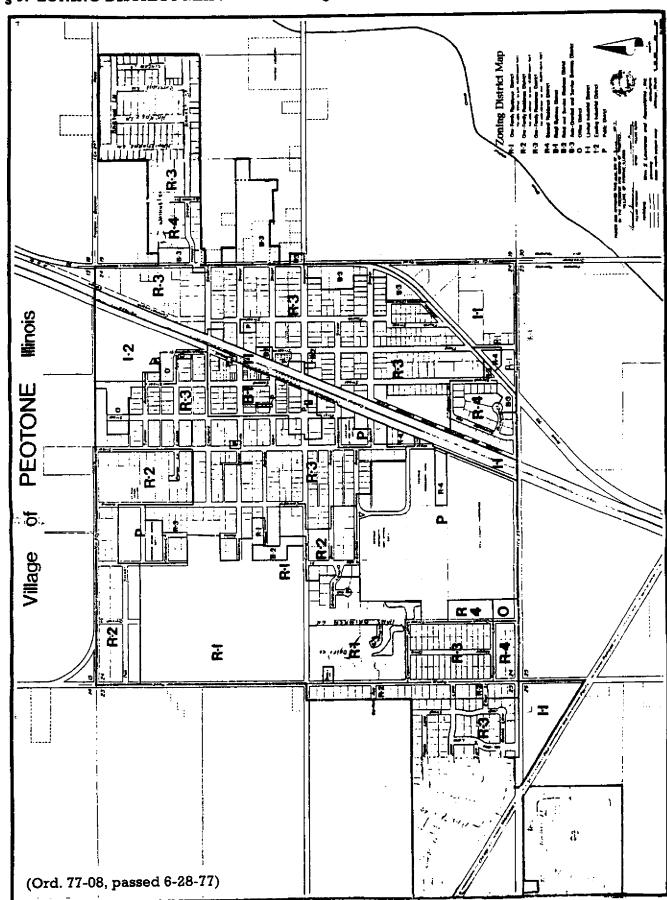


REAR LOT LINE



## § 9. ZONING DISTRICT MAP.

**Zoning Code** 



27<del>9</del>